

Vents : Vitesses semi-horaires et Directions des rafales de la Station Météo NetAtmo - Aix en Pce - 43°31'46.9"N 5°24'12.8"E - altitude 197m

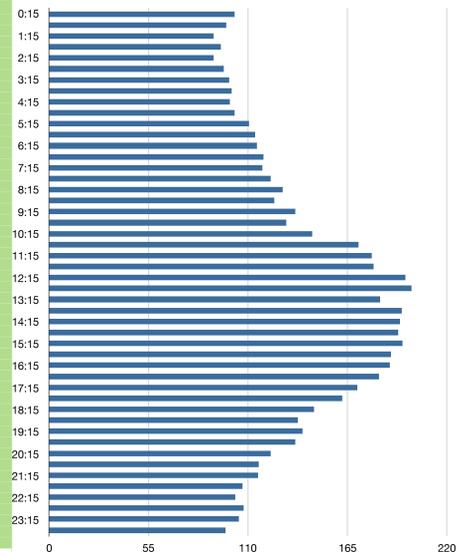
2017 Janvier

2017 Février

2017 Mars

Cumul Ventoux du trimestre selon l'heure (km)

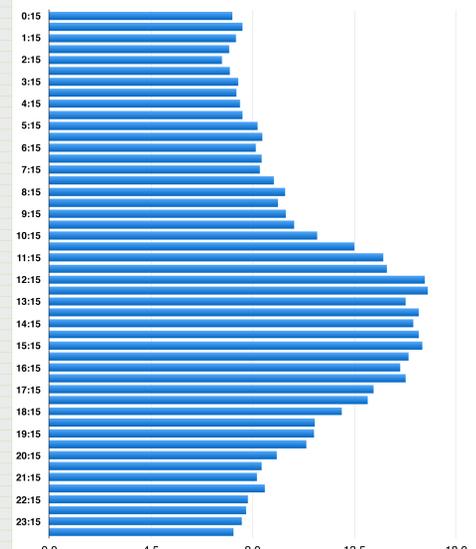
Table with 3 columns for months (Jan, Feb, Mar) and 24 rows for hours (01:15 to 23:45). Each cell contains wind speed and direction data.



Summary statistics table for wind speeds, including monthly and daily averages and maximums.

Summary statistics table for wind directions, including monthly and daily averages and maximums.

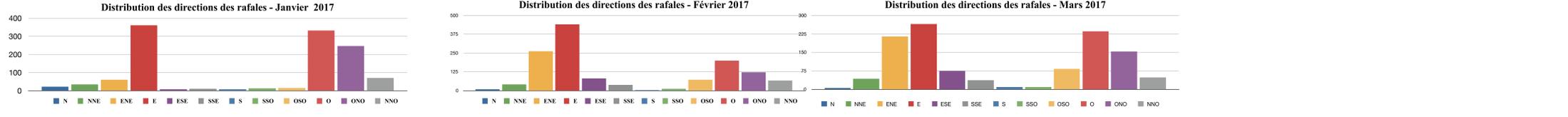
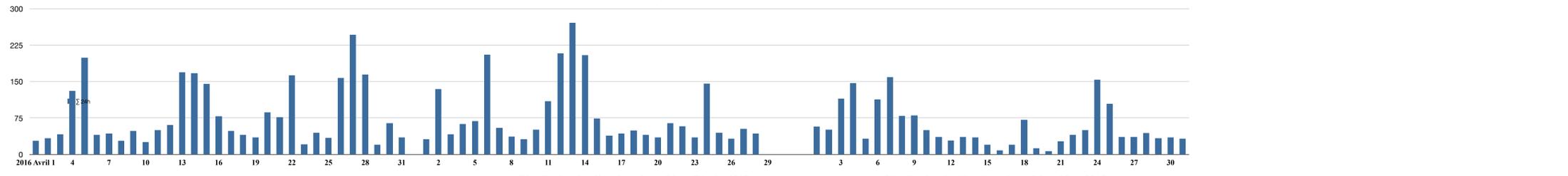
Main data table for wind speeds and directions, organized by hour and day.



Main data table for wind directions, organized by hour and day.

Summary statistics table for wind directions, including monthly and daily averages and maximums.

Janvier-Mars 2017 : Cumul ventoux quotidien (km)



Moyennes et Maxima des vents et rafales (km/h) des 48 mesures d'une journée

